PROPERTY LINE	
FIRE HYDRANT	
WATER VALVE	$\overset{\forall\forall}{\boxtimes}$
GAS VALVE	6V X
SEWER MANHOLE	S
SEWER CLEANOUT	
CURB INLET	
CATCH BASIN	
GUY WIRE	
UTILITY POLE	
SIGNPOST	
TRAFFIC SIGNAL CONTROL BOX	
POLE LIGHT	•
WELL	
BOLLARD	
IRRIGATION SLEEVE	IR I
OVERHEAD UTILITIES	ОНМ
WATER SERVICE, I" TYPE "K" COPPER	
SEWER SERVICE, 4" SDR 26	
STORM PIPE, PROPOSED, HDPE	
STORM PIPE, EXISTING	
STOCKADE FENCE	o
CHAINLINK FENCE	
SPLITRAIL FENCE	ΔΔ
U/G ELECTRICAL/TELE SERVICE	UE/UT
U/G ELECTRICAL CONDUIT	UE
U/G GAS LINE	6
U/G CAMERAL CONDUIT	сам
DIESEL PRODUCT	DSL
SUPER PRODUCT LINE	SUP
UNLEADED PRODUCT LINE	UNL
EXISTING MAJOR CONTOUR	100
EXISTING MINOR CONTOUR	100
PROPOSED MAJOR CONTOUR	
PROPOSED MINOR CONTOUR	
PROPOSED SPOT ELEVATION	+ ^{100.00}
EXISTING UNCHANGED SPOT ELEVATION	100.00
NOTES: I. SOME FEATURES IN LEGEND MAY NOT 2. DARKER LINES INDICATE NEW WORK.	

<u>LEGEND</u>

I. SOME FEATURES IN LEGEND MAY NOT HAVE BEEN USED. 2. DARKER LINES INDICATE NEW WORK, 3. DOTTED LINES INDICATE REMOVED ITEMS.

NO PARKING ANY TIME <2≻

 $\langle \downarrow \rangle$

<u>SIGN KEY</u>:

RESERVE

PARKING

3i

VAN ACCESSIBLE



HANDICAP SIGN R7-8 12"x18"

- MOUNTABLE CURB

S

3+1 MULTI-PRODUCT FUEL -DISPENSER W/ DIESEL

AIR COMPRESSOR -FOR FREE AIR

CONC. PAD FOR ICE CHEST -

0

DUMPSTER WITH WHITE -WINTL ENCLOSURE W A 13'-6"X15'-0"X6" THK CONC. PAD

R7-8A |2"x6" 5'-0" MOUNTING HEIGHT MIN., SEE PLAN FOR LOCATION

NO PARKING SIGN R7-I 12"x18" 5'-0" MOUNTING HEIGHT MIN., SEE PLAN FOR LOCATION

I) ALL SIGNS ARE TO CONFORM WITH N.Y.S.D.O.T.

2) SIGN POST TO BE SECURED IN BOLLARD WITH SAND

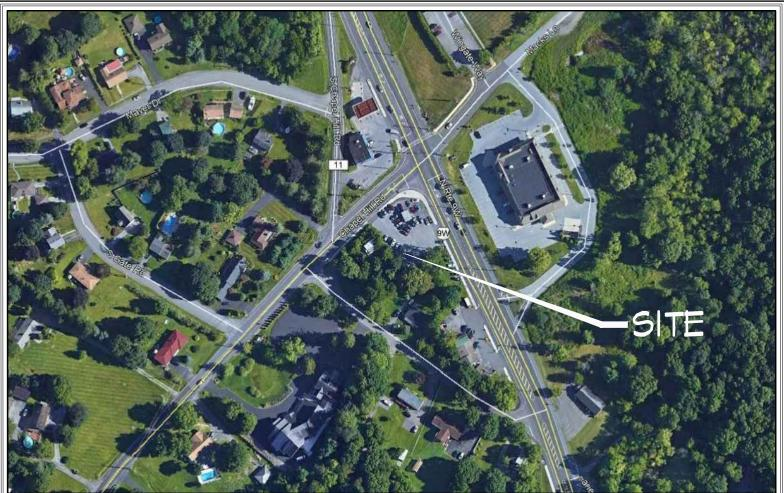
3) SIGNS SHALL BE MOUNTED TO GALVANIZED U CHANNEL POSTES IN THE LOCATIONS INDICATED ON THE PLAN.

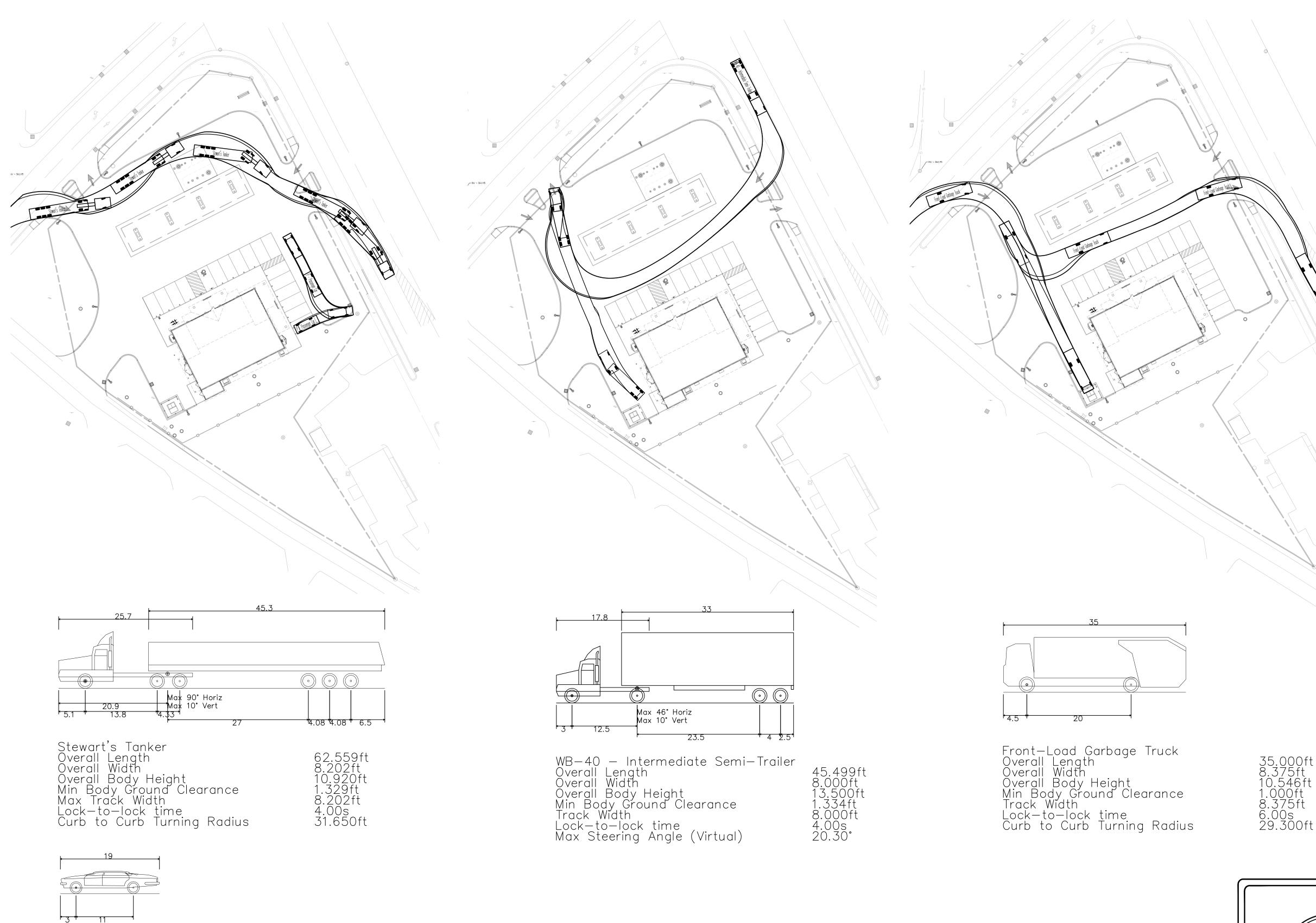
STANDARD SECTION 645.





		EXISTING	PROPOSED	REQUIRED			
	LOT AREA	51,638 SF (1.19 AC)	51,638 SF (1.19 AC)	1 <i>0,000</i> SF MIN.			
	LOT WIDTH	174 FT	174 FT	50 FT MIN.			
	LOT DEPTH	201 FT	201 FT	IOO FT MIN.			
	FRONTAGE	407 FT	407 FT	75 FT MIN.			
	FRONT BUILDING SETBACK (NE)	25 FT	71 FT	N/A			
	FRONT BUILDING SETBACK (NW)	21 FT	122 FT	N/A			
	SIDE BUILDING SETBACK (SW)	3I FT	39 FT	35 FT MIN.			
	REAR BUILDING SETBACK (SE)	I FT	37 FT	35 FT MIN.			
	FUEL DISPENSER FRONT SETBACK (NE)	N/A	50 FT	50 FT MIN.			
	FUEL DISPENSER FRONT SETBACK (NW)	N/A	50 FT	50 FT MIN.			
	LOT COVERAGE	38%	63 %	40 MAX.			
	BUILDING HEIGHT	N/A	24 FT	35 FT MAX.			
	BUILDING SIGN	N/A	2 @ 17 SF	42 SF			
	FREE-STANDING SIGN	@ ±24 SF	1 @ 40 SF	50 SF			
	LED PRICE SIGNS	N/A	2 @ 5 SF	N/A			
	PARKING SPACES, RETAIL (3,851) (SEE NOTE I)	N/A	16 SPACES	16 SPACES			
	NUMBER OF EMPLOYEES	N/A	3/SHIFT	N/A			
	SEATING CAPACITY (SEE NOTE 3)	N/A	16	N/A			
NOTES: I. RETAIL/SERVICE: 4 FOR EACH 1,000 SQUARE FEET OF GROSS FLOOR AREA. 2. NUMBER OF EMPLOYEES IS AVERAGE PER SHIFT. STAFFING CHANGES WITH SEASON AND DEMAND. 3. INTERIOR SEATING CAPACITY IS REFLECTIVE OF A STANDARD OF 4 INTERIOR BOOTHS. BOOTHS ARE NOT PERMANENT FIXTURES AND CAN BE MOVED, REMOVED OR ADDED AS NEEDED.							
	EXISTING <u>SITE USAGE DATA</u>		PROPOSED SITE USAGE DATA				
	GREENSPACE 32,048 SF (62	%)	GREENSPACE	19,225 SF (37%)			
	BUILDING 3,822 SF (19	%)	BUILDING	3,851 SF (7%)			

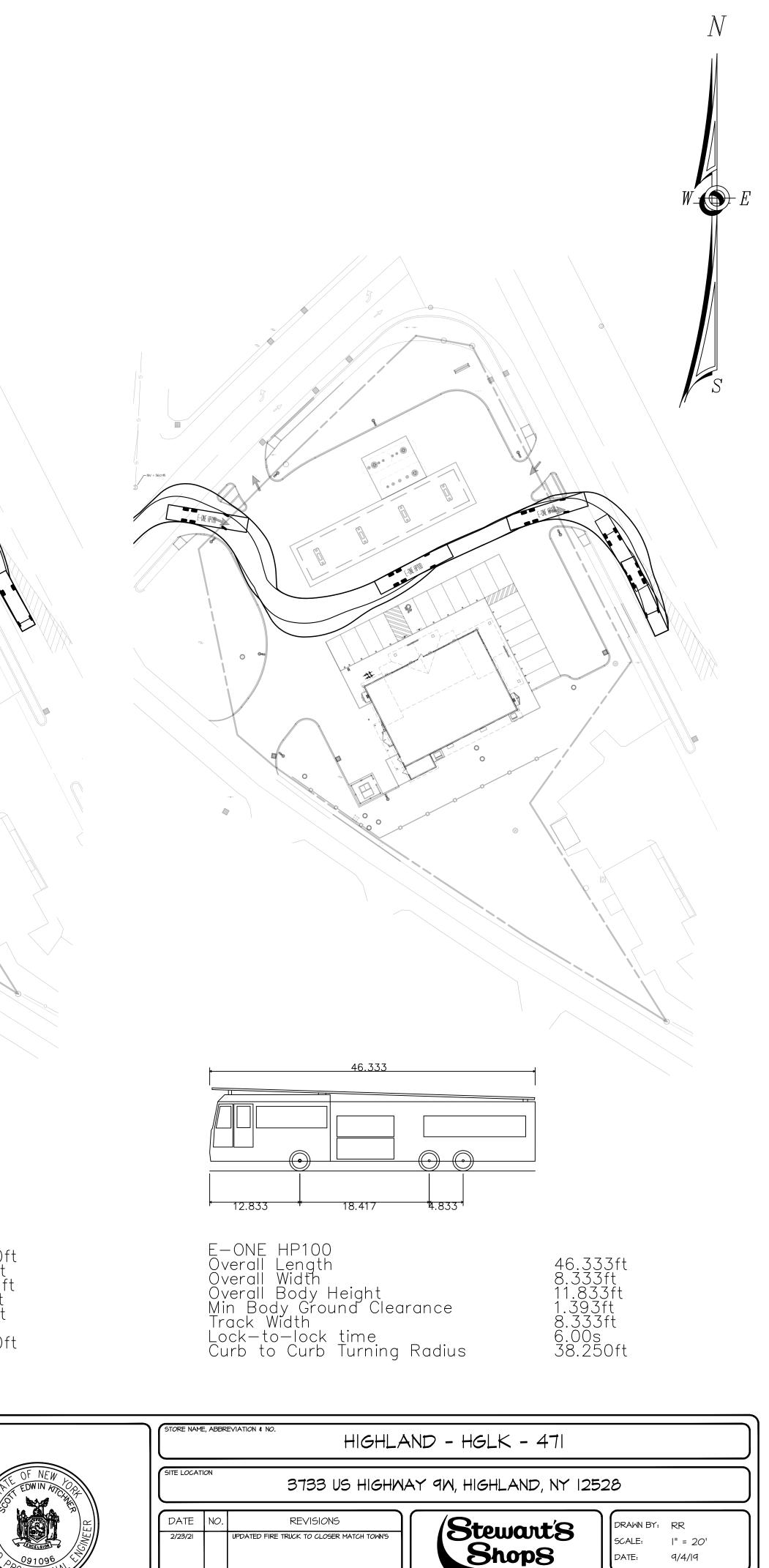




P — Passenger Car Overall Length Overall Width Overall Body Height Min Body Ground Clearance Track Width Lock—to—lock time Max Steering Angle (Virtual)

19.000ft 7.000ft 4.300ft 1.115ft 6.000ft 4.00s 31.60°





		L .
O THIS DOCUMENT BY OTHER THAN AN AUTHORIZED SCIONAL ENGINEER IS ILLEGAL AND A VIOLATION OF	¢.	
BIONAL ENGINEER IS ILLEGAL AND A VIOLATION OF IE NEW YORK STATE EDUCATION LAW		

FAX (518)581-120

SARATOGA SPRINGS, NY 12866

L. (518)581-1200

TRUCK ROUTING PLAN

DRAWING NO.

5-8